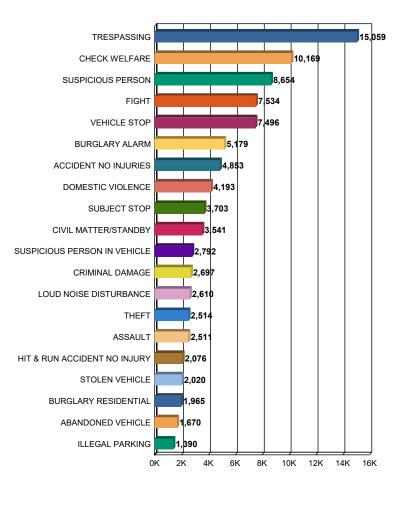
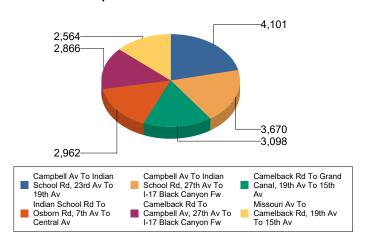


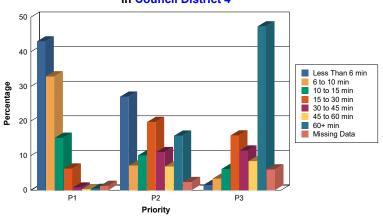
Count of Dispatched/ Callback/ Self-Initiated (OV) Calls For Top Final Call Types in Council District 4



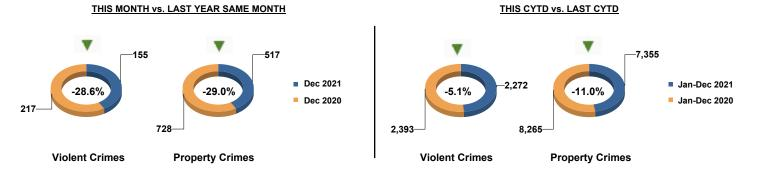
Count of Dispatched/ Callback/ Self-Initiated (OV) Calls For Top Grid Areas in Council District 4



Dispatched Response Times by Priority in Council District 4



UCR Part I Violent and Property Crimes in Council District 4



Any data that had missing or incorrect information may not be properly depicted in this report. Each top list may have other data tied for the lowest count displayed that is not shown. Crime data in this report is based on Uniform Crime Reporting (UCR) criteria which are not equivalent to Arizona Revised Statutes (ARS). Part One property crimes include motor vehicle theft, burglary, arson, and theft /larceny. Part One Violent Crimes include criminal homicide, rape, robbery, and aggravated assault.



PHOENIX POLICE DEPARTMENT

Crime Analysis and Research Unit Ijf 2/9/2022 Source: ITBCDCv01\vIncident, U:\Recurring Reports\Compstat Reports\CFS_Reports\CFS Council District Reports\YearEnd_CFS CD.rpt

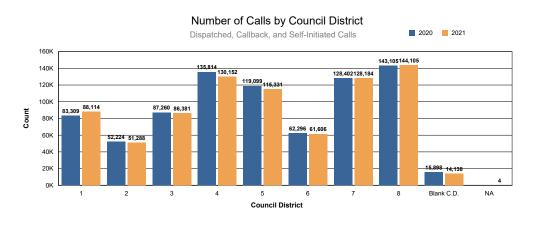


Top Final Call Types Citywide Dispatched/Callback/ Self-Initiated Calls For 01/01/21 - 12/31/21

Total 418T TRESPASSING 82,695 900 CHECK WELFARE 66,285 511V VEHICLE STOP 50,054 647 SUSPICIOUS PERSON 48,326 239 FIGHT 42.405 459A BURGLARY ALARM 36.116 961 ACCIDENT NO INJURIES 30.515 418 CIVIL MATTER/STANDBY 24,631 415F DOMESTIC VIOLENCE 23,628 511P SUBJECT STOP 20,682 Other Call Types 393,966 819,303 Total

Top Grid Areas Citywide For Dispatched/ Callback/ Self-Initiated (OV) Calls For Service For 01/01/21 - 12/31/21

	CD	Total
Blank Grid		14,102
BA27: R.R. Tracks/Buchanan St To Van Buren St, Central Av To 7th Av	7	4,816
BA26: R.R. Tracks/Buchanan St To Van Buren St, 7th Av To 15th Av	7	4,535
Cl22: Mountain View Rd To Peoria Av/Shea Bl, I-17 Black Canyon Fw To 31st Av	1	4,215
BH24: Indian School Rd To Campbell Av, 19th Av To 23rd Av	4	4,101
BH23B: Indian School Rd To Campbell Av, I-17 Black Canyon Fw To 27th Av	4	3,670
CC25: Maryland Av To Glendale Av, 15th Av To 19th Av	5	3,652
DB22: Cactus Rd To Sweetwater Av, I-17 Black Canyon Fw To 31st Av	1	3,635
BB27: Van Buren St To Roosevelt St, Central Av To 7th Av	7	3,629
DG25: Paradise Ln To Bell Rd, 15th Av To 19th Av	3	3,578
Total		819,303



Citywide Dispatched Calls for Service **Response Times by Priority**

	Dispatched				
	P1	P2	P3		
Less Than 6 min	39%	4%	1%		
6 to 10 min	35%	10%	4%		
10 to 15 min	16%	15%	7%		
15 to 30 min	7%	28%	18%		
30 to 45 min	1%	14%	12%		
45 to 60 min	0%	8%	9%		
60+ min	0%	18%	43%		
Missing Data	1%	3%	6%		

UCR Part I Violent and Property Crimes Citywide

	THIS MONTH	vs. LAST YEAR S	AME MONTH	THIS	THIS CYTD vs. LAST CYTD			THIS MONTH vs. PREVIOUS MONTH			
	12/1/2020 - <u>12/31/2020</u>	12/1/2021 - <u>12/31/2021</u>	% Chg	1/1/2020 - <u>12/31/2020</u>	1/1/2021 - <u>12/31/2021</u>	% Chg	11/1/2021 - <u>11/30/2021</u>	12/1/2021 - <u>12/31/2021</u>	% Chg		
Citywide:											
Violent Crimes	1,098	931	-15.2% 🔻	13,659	13,125	-3.9% 🔻	1,012	931	-8.0% 🔻		
Property Crimes	5,012	4,384	-12.5% 🔻	51,386	51,095	-0.6% 🔻	4,369	4,384	0.3% 🔺		

Any calls for service (CFS) that had missing or incorrect information may not be properly depicted in this report. Calls are based on the final radio code as entered by Communications and /or Patrol. All dispatched/callback/self-initiated calls are included regardless of the final disposition of the call (i.e. report written, no action required, etc.). Non diispatched calls are not included. Each top list may have other data tied for the lowest count displayed that is not shown. Grid boundaries changed effective October 20, 2014. The information in this report is based on georeferenced addresses and may change as the geobase is improved and/or updated. Any inaccuracies in the geobase may result in addresses georeferencing to the incorrect grid, beat, squad, precinct or council district This report is also based on Uniform Crime Reporting (UCR) criteria which are not equivalent to Arizona Revised Statutes (ARS) statistics; therefore, this data cannot be directly compared to ARS reports. Under the hierarchy rule of UCR, only the most severe offense of an incident is counted. Part One property crimes include motor vehicle theft, burglary, arson, and theft /larceny. Part One Violent Crimes include criminal homicide, rape, robbery, and aggravated assault. Homicides, rapes, and aggravated assaults are counted per victim. Numbers may differ from other published reports due to case updates/reclassifications and/or to differences associated with unfounded incidents. N/C = not calculable.

